

City of Seal Beach Local Coastal Program

LCP Goals and Policy Workshop 3 August 21, 2018

WORKSHOP PURPOSE

- Present LCP goal/policy topics & document organization
- Identify preferred policy approaches and priorities
- Evaluate policy alternatives suggested from the public
- Additional Resources from past workshops:
 - Vulnerability Assessment & Workshop 2 Slides:
 - <u>https://www.sealbeachca.gov/Departments/Departments/Commu</u> <u>nity-Development/Local-Coastal-Plan-Project</u>
 - Coastal Commission Sea Level Rise Adopted Policy Guidance:
 - <u>https://www.coastal.ca.gov/climate/slrguidance.html</u>
 - California Coastal Act
 - <u>https://www.coastal.ca.gov/laws/</u>





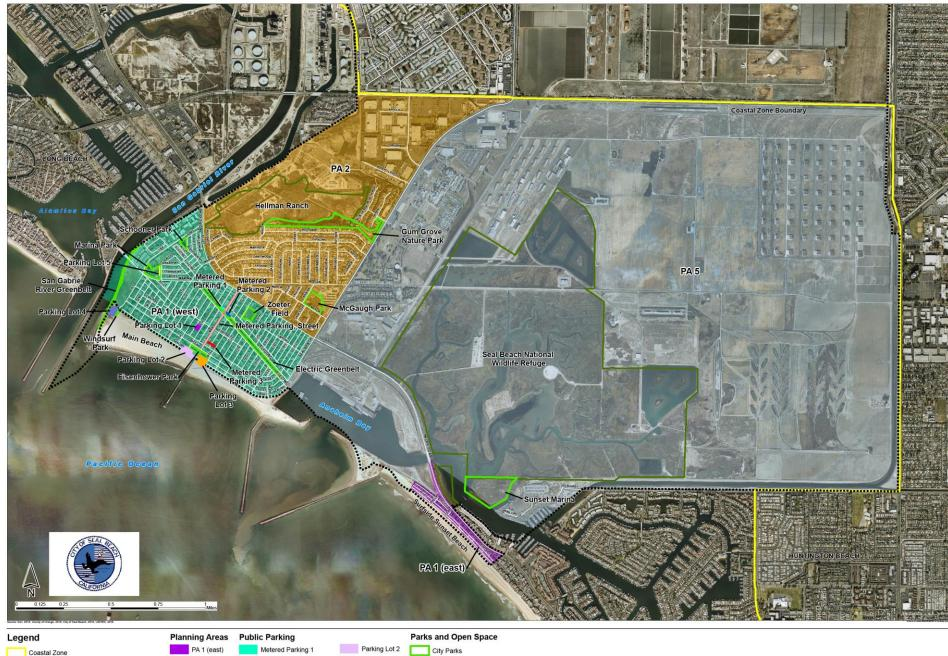
WHAT IS A LOCAL COASTAL PROGRAM


- Consists of a Land Use Plan (LUP) and Local Implementation Plan (LIP)
- Guides development in Coastal Zone once LCP is certified by the Coastal Commission
- City was awarded grant funding by the Coastal Commission to complete an LCP











Parking Lot 3

Parking Lot 5

Parking Lot 4

Open Space

Seal Beach City Limit

LCP HISTORY AND PROCESS

- 2017: Coastal Commission provided grant funding to prepare and certify an LCP
 - The City selected Michael Baker International as a consultant to conduct community outreach and prepare the LCP
 - Moffat & Nichol serves as subconsultant to conduct the sea level rise vulnerability assessment
- 2018: Initiated LCP Preparation in coordination with the Coastal Commission





BENEFITS OF A CERTIFIED LCP

- Development applications and permit issuance authority within the Coastal Zone is delegated to the City
- Coastal Development Permit processing is streamlined through the City instead of Coastal Commission
- City controls local decision making in accordance with the Coastal Act
- A Certified LCP does not put additional regulations or burdens on City residents





COMPONENTS OF AN LCP

- Land Use Plan
 - Similar to a General Plan
 - Contains land use goals and policies to be used by decision-makers when reviewing projects within the coastal zone
- Local Implementation Plan
 - Incorporated as part of the Zoning Ordinance
 - Program to identify systems, procedures, or techniques that implement LCP goals and policies





GOALS & POLICIES

- Goal Seal Beach General Plan Example
- Maintain participation in a public transit system that provides mobility to City residents and employees as a logical alternative to automobile travel
- **Policy** Seal Beach General Plan Example
- Coordinate with OCTA and other appropriate entities to improve bus service to and within the City








COASTAL ACT POLICY PRIORITIES

- Coastal Dependent Land Uses
- Environmentally Sensitive Habitat Areas
- Low Cost Visitor Serving Facilities
- Marine Resources
- Public Access
- Recreational Facilities
- Sea Level Rise
- Scenic Resources









LUP DOCUMENT ORGANIZATION

- Chapter 2: Land Use and Development
 - General development policies, visitor-serving facilities, coastal related development, tidelands/submerged lands, transportation, and other development.
- Chapter 3: Public Access and Recreation
 - Shoreline access, recreation facilities, vessel launching and storage
- Chapter 4: Coastal Resources
 - Environmentally sensitive habitat areas, scenic resources, water quality, cultural resources
- Chapter 5: Coastal Hazards
 - Sea level rise, floods, erosion, geologic/seismic, fire





HOW POLICIES ARE DEVELOPED

- The Coastal Act
- Coastal Commission LCP Preparation Guidance
 - Ongoing coordination throughout LCP process
- Seal Beach General Plan
- Previous Seal Beach LCP (not certified)
- Reviewed Recently Certified LCP Land Use Plans
- Community Input





COMMUNITY OUTREACH SUMMARY

- Stakeholder Meetings
 - April $10^{th} 25^{th}$ at City Hall
- Pop-Up Booth Workshop: Vision, Issues and Opportunities
 - April 27th at the Seal Beach Car Show
- Sea Level Rise Vulnerability Assessment and Adaption
 - July 17th at the Marina Center
- LCP Goals and Policy Workshop
 - August 21st at the Marina Center





INPUT INFORMS POLICY

- Public Concern: Trash brought to the beach via San Gabriel River after heavy storms
 - Potential LCP Policy: Pursue a regional approach to watershed management, particularly in regard to the San Gabriel River, and coordinate improvements within the coastal zone with local, state, federal and community-based organizations and agencies, including all jurisdictions located upstream on the San Gabriel River.





INPUT INFORMS POLICY

- Public Concern: Congested parking during the summer months
 - Potential LCP Policy: Provide sufficient, well-designed, and convenient on-street and off-street parking facilities throughout the coastal zone.
 - Potential LCP Policy: Consolidate parking, where appropriate in the coastal zone, to eliminate the number of ingress and egress points onto arterials.
 - Potential LCP Policy: Ensure new development within the coastal zone provides adequate parking facilities consistent with applicable city parking regulations.





INPUT INFORMS POLICY

- Public Concern: Coastal flooding and erosion south of the pier on Main Beach
 - Potential LCP Policy: Maintain wide sandy beaches through sand replenishment programs to provide critical protection against tsunami, storm surge, and rogue waves.





HOW WILL MY INPUT BE USED?

- Participants will be informed about the process of developing an LCP consistent with Coastal Commission regulations
- Gathering information and public feedback that will help inform LCP policy development
- Identify key priority areas and policy suggestions to inform our approach moving forward







ΑCTIVITYΑ

Top Priority Activity

- Review Coastal Commission priority policy topics
- Consider priority policies within the context of the Seal Beach Coastal Zone and your knowledge of the community
- Vote on your priority policy topic with a painters dot sticker on the board
- Review what others consider their priority policy topic





ACTIVITY B

Future Seal Beach

- Consider your future aspirations for the Seal Beach Coastal Zone
 - What do you hope the community looks like in 10 years? 20 years? 50 years?
- Write down your thoughts and post on the board
 - One thought per post-it note
- Review what others aspire for future Seal Beach





ACTIVITY C

Coastal Zone SWOT

- Consider the strengths, weaknesses, opportunities and threats for the Seal Beach Coastal Zone
 - Review the prompts on the board to spur your understanding of SWOT considerations within the context of Seal Beach coastal zone
- Post your thoughts on the board, and review what others have posted





ACTIVITY D

Write Your Own LCP Policy

- Consider Coastal Commission priority policy areas (Activity A), your aspirations for Seal Beach (Activity B), and your responses to the SWOT analysis (Activity C)
- Define a goal you want to achieve
- Draft your policy to define a strategy or implementation step to achieve the goal
- Follow the steps to write your own LCP Policy





ACTIVITY E

Comment Card

- For any additional thoughts, concerns or comments on the LCP process
- Located on the clipboards at the back table







